### **611 E. EDINBURG AVENUE**

Elsa, TX 78543



SALE PRICE LEASE RATE \$950,000

Negotiable

Michael Pacheco

956 739 5172



### 611 E. EDINBURG AVENUE

Elsa, TX 78543

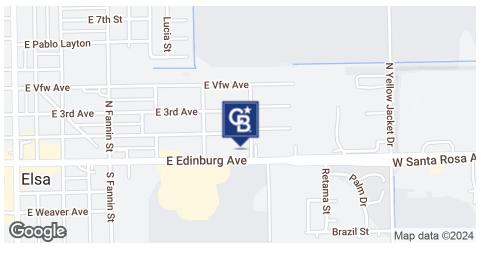


#### PROPERTY DESCRIPTION

Situated on Elsa's major arterial roadway and minutes from I-69C, this freestanding commercial property includes 7,848 square feet of high quality commercial improvements and over 25 parking spaces. With over 16,000 vehicles per day in traffic on Edinburg Avenue, this property is ideal for any retail end-user or investor.

#### PROPERTY HIGHLIGHTS

- Freestanding Building
- · High Traffic Area
- Easily Accessible



#### **OFFERING SUMMARY**

Sale Price:	\$950,000
Lease Rate:	Negotiable
Lot Size:	.81 AC
Building Size:	7,848 SF
Lot Dimensions:	210' x 170'

DEMOGRAPHICS	1 MILE	3 MILES	5 MILES	
Total Households	1,178	4,108	8,377	
Total Population	3,899	15,165	32,777	
Average HH Income	\$36.166	\$36.650	\$37.894	

#### Michael Pacheco

956 739 5172



### 611 E. EDINBURG AVENUE

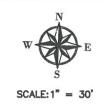
Elsa, TX 78543




#### **Michael Pacheco**

956 739 5172







SURVEY NOTES:

1. BASIS OF BEARING THE SOUTH R.O.W. LINE OF LOT STATE HIGHWAY 107, SALINAS SUBDIVISION PHASE 1, AS PER THE MAP OR PLAT THEREOF RECORDED IN VOLUME 25, PAGE 164B, MAP RECORDS OF HIDALGO COUNTY,

- 2. BEARINGS SHOWN ARE BASED ON SALINAS SUBDIVISION PHASE 1, AS PER THE MAP OR PLAT THEREOF RECORDED IN VOLUME 25, PAGE 164B, MAP RECORDS OF HIDALGO COUNTY, TEXAS.
- 3. ALL HORIZONTAL CONTROL ON THIS PROJECT WAS ESTABLISHED UTILIZING RTK GPS METHODS.
- 4. THE SURVEYOR DID NOT PREPARE AN ABSTRACT OF TITLE. TITLE WORK WAS FURNISHED BY WFG NATIONAL TITLE INSURANCE COMPANY, UNDER GF NO. 170310, AND TITLE COMMITMENT DATED EFFECTIVE OCTOBER 21, 2020. SURVEYOR ASSUMES NO LIABILITY FOR THE ACCURACY OF THE TITLE WORK

## THE FOLLOWING MATTERS AND ALL TERMS OF THE DOCUMENTS CREATING OR OFFERING EVIDENCE OF THE MATTERS:

- 5. SUBJECT TO THE SUBDIVISION RULES AND REGULATIONS OF THE COUNTY OF HIDALGO AND/OR ORDINANCES OR GOVERNMENTAL REGULATIONS OF THE CITY IN WHICH THE PROPERTY MAY BE LOCATED OR HOLDING EXTRA TERRITORIAL MINISTRATION OF SAID RECORDED. JURISDICTION OF SAID PROPERTY.
- STATUTORY EASEMENTS, RULES, REGULATIONS AND RIGHTS IN FAVOR OF HIDALGO. AND CAMERON COUNTIES WATER CONTROL AND IMPROVEMENT
- ROADWAY AND 20 FOOT UTILITY EASEMENT ALONG THE REAR AS SHOWN ON THE MAP OF SALINAS SUBDIVISION PHASE I, RECORDED IN VOLUME 25, PAGE 1648, MAP RECORDS OF HIDALGO COUNTY, TEXAS.
- NONE-EXCLUSIVE EASEMENT IN FAVOR OF FD VALLEY PARTNERS, LTD AS SHOWN BY INSTRUMENT DATED NOVEMBER 21, 2000, FILED JANUARY 22, 2001 UNDER DOCUMENT NUMBER 937308, OFFICIAL RECORDS OF HIDALGO COUNTY, TEXAS.
- d. RIGHT OF WAY EASEMENT IN FAVOR OF CENTRAL POWER AND LIGHT COMPANY AS SHOWN BY INSTRUMENT DATED APRIL 18, 2001, FILED MAY 31, 2001 UNDER DOCUMENT NUMBER 975081, OFFICIAL RECORDS OF HIDALGO COUNTY, TEXAS.

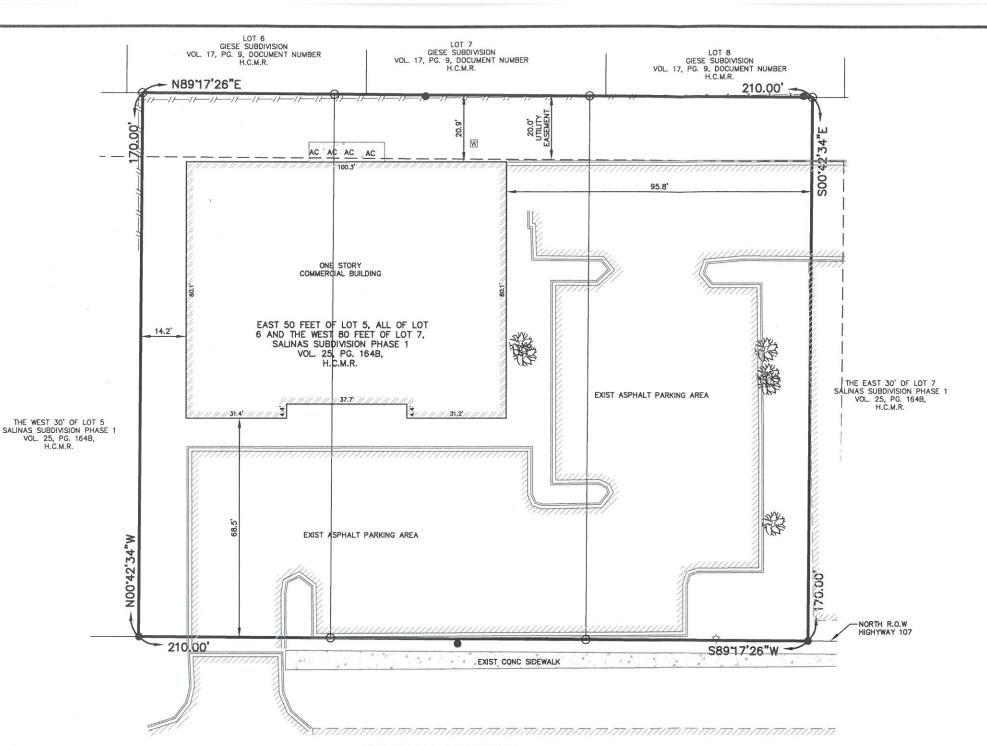
#### PLAT SHOWING

EAST 50 FEET OF LOT 5, ALL OF LOT 6 AND THE WEST 80 FEET OF LOT 7, SALINAS SUBDIVISION PHASE 1 AN ADDITION TO THE CITY OF ELSA, HIDALGO COUNTY, TEXAS, AS PER MAP OR PLAT THEREOF RECORDED IN VOLUME 25, PAGE 1648, DOCUMENT NUMBER , MAP RECORDS OF HIDALGO COUNTY, TEXAS.



SAM Engineering & Surveying 200 S. 10TH STREET, SUITE 1500 TEL: (956) 702-8880

MCALLEN, TEXAS 78501 FAX: (956) 702-8883 SURVEY FIRM REG. No. 101416-00



**STATE HIGHWAY 107** (R.O.W. 100.0')

I, LEO L RODRIGUEZ, JR., CERTIFY THAT THIS PLAT REPRESENTS THE FACTS FOUND ON THE GROUND AT THE TIME OF SURVEY AND THAT THERE ARE NO VISIBLE OR APPARENT EASEMENTS, DISCREPANCIES, CONFLICTS, OR SHORTAGES IN AREA OR BOUNDARY LINES, OR ANY ENCROACHMENTS, OR OVERLAPPING OF IMPROVEMENTS OR VISIBLE EASEMENTS EXCEPT AS SHOWN ON THIS PLAT. NO SUBSURFACE UTILITIES OR SERVICE CONNECTIONS ARE SHOWN, © COPYRIGHT 2018 SAM ENGINEERING & SURVEYING. THIS SURVEY WAS PROVIDED IN MULTIPLE ORIGINALS SOLELY FOR THE BORROWER NAMED HEREON, IN CONJUNCTION WITH THE ORIGINAL TRANSACTION WHICH SHALL TAKE PLACE WITHIN 6 MONTHS AFTER THE SURVEY WAS PROVIDED. NO LICENSE HAS BEEN CREATED OR IMPLIED COPY THIS SURVEY. SURVEY VALID ONLY IF PRINT HAS ORIGINAL SEAL AND SIGNATURE. TE OF TELYN REGISTERED LEO L. RODRIGUEZ, JR. ED RESERVACIONES OF A ST 2448 O SURVE

11/53/50 LEO L. RODRIGUEZ, JR. DATE REGISTERED PROFESSIONAL LAND SURVEYOR NO. 2448

JOB NUMBER DRAWN BY RVWD. BY DATE SUR 20.618 A. M. LLR. 11/23/2020

SHEET 1 OF 1: SURVEY PLAT

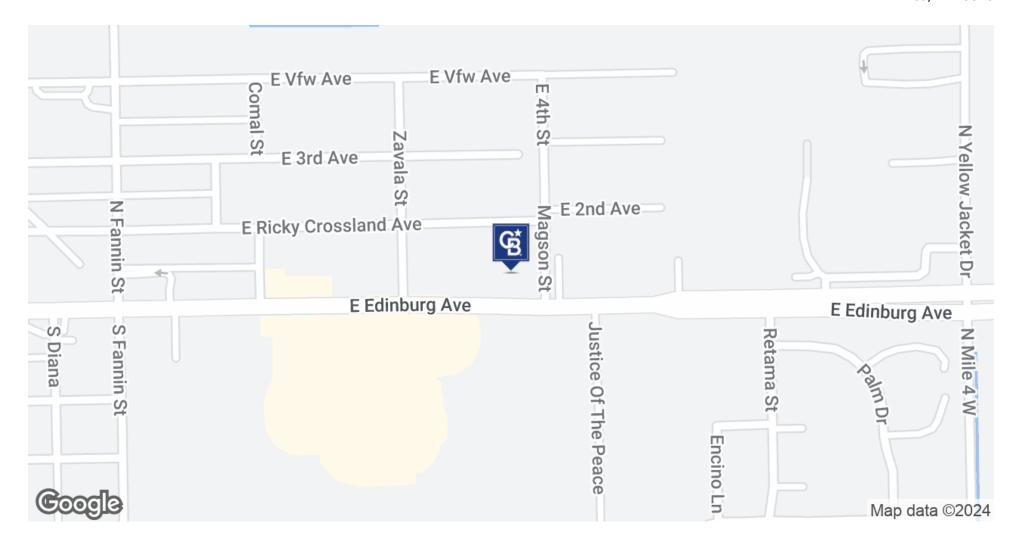
SETBACK NOTES: ALL SETBACKS AS PER CITY ORDINANCE

GENERAL NOTES: ADDRESS: HWY 107, ELSA, TEXAS, 78538 SURVEYED: NOVEMBER 11, 2020 REQUESTED BY: BLANCA VILLALOBOS — IBC BANK

FLOOD ZONE DESIGNATION: FEMA has not completed a study to determine flood hazard for the selected location; therefore, a flood map has not been published at this time. You can contact your community or the FEMA FMIX for more information about flood risk and flood insurance in your community.

### 611 E. EDINBURG AVENUE

Elsa, TX 78543



#### **Michael Pacheco**

956 739 5172



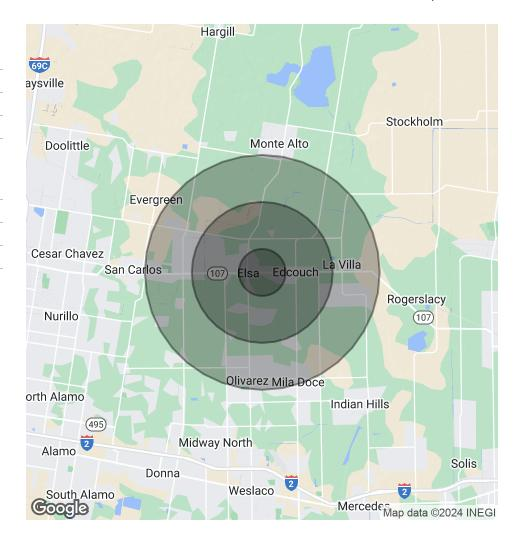
### 611 E. EDINBURG AVENUE

Elsa, TX 78543

POPULATION	1 MILE	3 MILES	5 MILES
Total Population	3,899	15,165	32,777
Average Age	27.9	26.4	25.6
Average Age (Male)	26.1	24.2	23.7
Average Age (Female)	32.7	30.5	28.8

HOUSEHOLDS & INCOME	1 MILE	3 MILES	5 MILES
Total Households	1,178	4,108	8,377
# of Persons per HH	3.3	3.7	3.9
Average HH Income	\$36,166	\$36,650	\$37,894
Average House Value	\$64,143	\$66,971	\$73,468

<sup>\*</sup> Demographic data derived from 2020 ACS - US Census



#### Michael Pacheco

956 739 5172

