DEVELOPMENT OPPORTUNITY

Town Center Drive Taylors, SC 29687



ACREAGE +/-9.74 ACRES
SALE PRICE \$255,900/ACRE

Rick Cauthen 864 250 2800



DEVELOPMENT OPPORTUNITY

Town Center Drive Taylors, SC 29687





OFFERING SUMMARY

Sale Price:	\$255,900 / acre		
Lot Size:	+/-9.74 Acres		
Price / Acre:	\$255,900		
Zonina:	C-3 City of Greer		

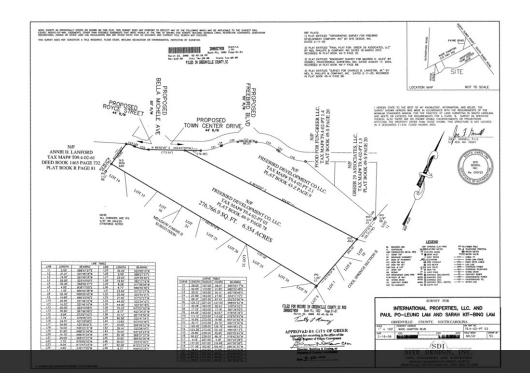
PROPERTY HIGHLIGHTS

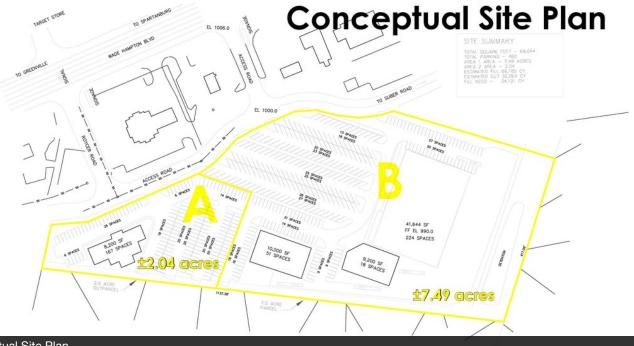
- +/-9.74 acres, including corner parcels
- · Mixed use development site
- Subdividable (1 acre minimum)
- · All utilities available
- Multiple points of access (Wade Hampton Blvd., S. Suber Rd., Bell Michele St., Freebird Blvd.)
- · Excellent site for restaurant, retail, medical office, hospitality, multifamily, mixed use
- 2021 Traffic Counts: 43,100 VPD (Wade Hampton Blvd.), 11,100 VPD (S. Suber Rd.)
- Greenville County Tax Map Numbers: T009040200202 & T009040200301

COLDWELL BANKER COMMERCIAL CAINE

DEVELOPMENT OPPORTUNITY

Town Center Drive Taylors, SC 29687





Conceptual Site Plan

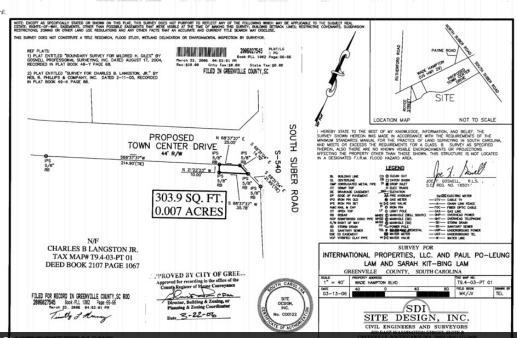
Rick Cauthen 864 250 2800

Survey




DEVELOPMENT OPPORTUNITY

Town Center Drive Taylors, SC 29687



Corner Parcel for Signage



Corner Parcel for Signage

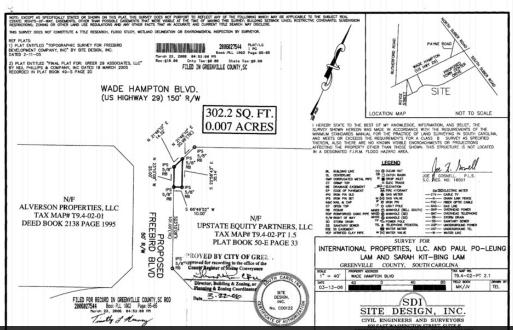
Rick Cauthen 864 250 2800





DEVELOPMENT OPPORTUNITY

Town Center Drive Taylors, SC 29687



Corner Parcel for Signage

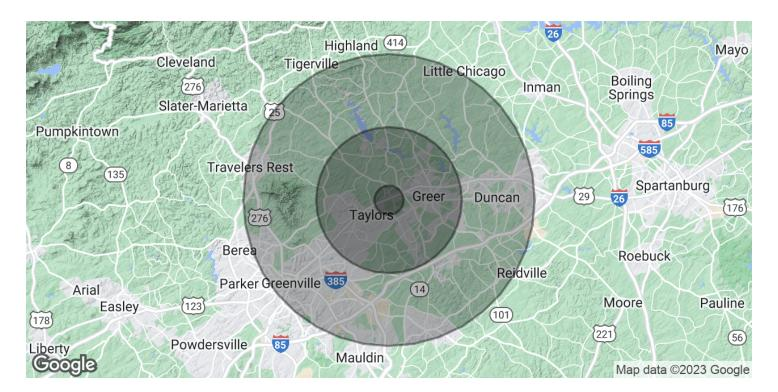


Rick Cauthen 864 250 2800



DEVELOPMENT OPPORTUNITY

Town Center Drive Taylors, SC 29687



POPULATION	1 MILE	5 MILES	10 MILES
Total Population	1,452	38,311	221,077
Average Age	40.9	38.6	37.7
Average Age (Male)	40.4	37.7	36.2
Average Age (Female)	41.9	39.3	39.1
HOUSEHOLDS & INCOME	1 MILE	5 MILES	10 MILES
Total Households	562	14,468	87,983
# of Persons per HH	2.6	2.6	2.5
Average HH Income	\$66,986	\$67,268	\$63,083
Average House Value		\$162,048	\$191,985

^{*} Demographic data derived from 2020 ACS - US Census

COLDWELL BANKER COMMERCIAL CAINE