SALE

RETAIL SPACE & 9 APARTMENTS W WAREHOUSE & YARD

229 E 153rd St Harvey, IL 60426



PROPERTY DESCRIPTION

Added Value Opportunity, Needs Buildout

1st Floor retail space 43' by 105' 4,520 sf can be 1 or 2 units 10' Ceiling Height. Rear Warehouse 15,500 sf & 2- 10x10 Garage Doors with 13' 2" Ceiling Height. Second Floor 4,520 sf 9 Apartments shells studded out w drains and gas lines in place needs finish buildout. Material on site to help complete project negotiable. Individual Electric meters. Apartments Studio & 1 Bd / Sizes 1. 14'x25' 2. 14'x25' 3. 14'x25' 4. 14' x 20' 5. 14' x 18' 6. 20'x24' 7. 20' x 25' 8. 20'x25' 9. 16' x 26'. Pace Buss Across street Train Station nearby. Great opportunity to run your business here and collect rent. Roof replaced 2018 -2019 Taxes 2021 \$62,848.00 or \$3.14 sf

PROPERTY HIGHLIGHTS

- Located Across from Pace Bus Station & 1.5 Blocks to Train Station
- Retail Space & 9 Apartments Warehouse & Fenced Yard

OFFERING SUMMARY

Sale Price:			\$295,000
Number of Units:			12
Lot Size:			37,360 SF
Building Size:			20,020 SF
Zoning:		DE	B Downtown Business
APN:			29-17-209-007
DE: (0.00 t D.) (0.00	4 > 41 =	0 \ /// 5 0	5 \ 4U = 0

DEMOGRAPHICS	1 MILE	3 MILES	5 MILES
Total Households	5,889	38,536	108,690
Total Population	12.159	93.816	264.007


Ken Peach



SALE

RETAIL SPACE & 9 APARTMENTS W WAREHOUSE & YARD

229 E 153rd St Harvey, IL 60426









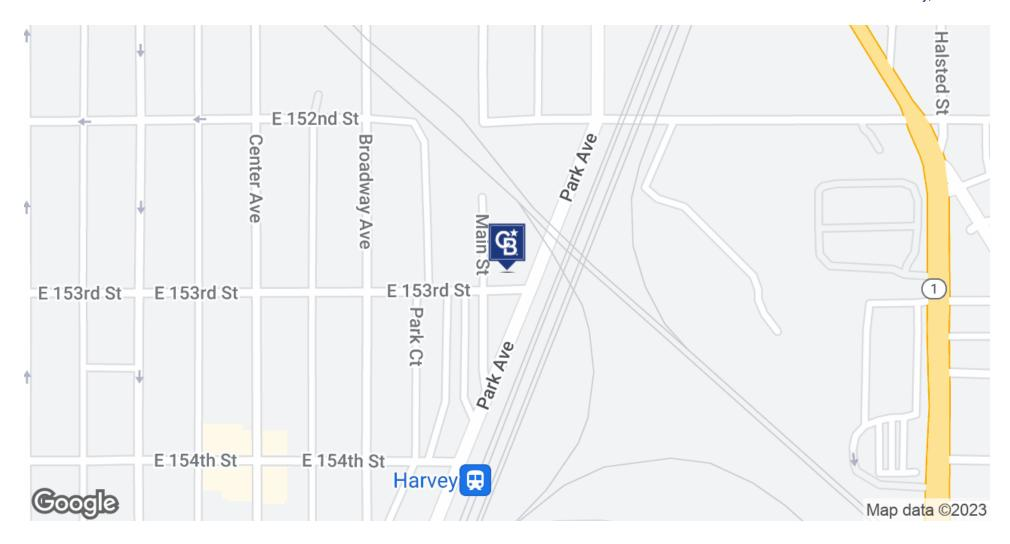
Ken Peach



SALE

RETAIL SPACE & 9 APARTMENTS W WAREHOUSE & YARD

229 E 153rd St Harvey, IL 60426



Ken Peach



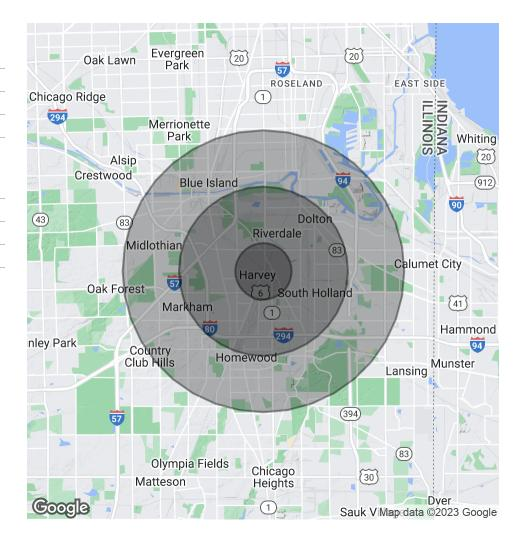


RETAIL SPACE & 9 APARTMENTS W WAREHOUSE & YARD

229 E 153rd St Harvey, IL 60426

POPULATION	1 MILE	3 MILES	5 MILES
Total Population	12,159	93,816	264,007
Average Age	36.4	35.5	36.9
Average Age (Male)	36.9	31.8	34
Average Age (Female)	37.1	38.6	39.7
HOUSEHOLDS & INCOME	1 MILE	3 MILES	5 MILES
Total Households	5,889	38,536	108,690
# of Persons per HH	2.1	2.4	2.4
Average HH Income	\$37,003	\$48,117	\$55,968
Average House Value	\$80,472	\$100,711	\$122,484

^{*} Demographic data derived from 2020 ACS - US Census



Ken Peach

