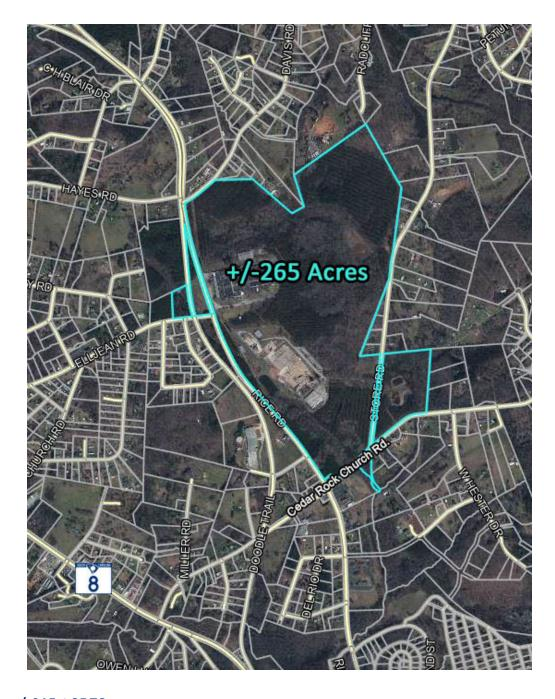


REDEVELOPMENT OPPORTUNITY

Store Road and Rice Road Easley, SC 29640



AVAILABLE: +/-265 ACRES

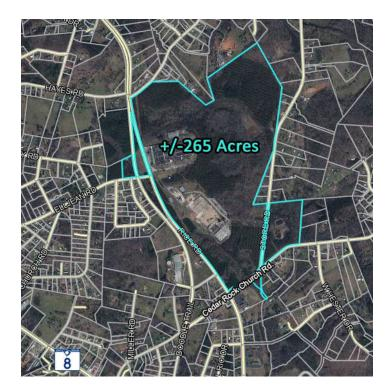
Sammy DuBose 864 250 6836



SALE

REDEVELOPMENT OPPORTUNITY

Store Road and Rice Road Easley, SC 29640





Sale Price CONTACT AGENT

OFFERING SUMMARY

| Lot Size: | +/-265 Acres |
|------------------------|---------------------------|
| Zoning: | Unzoned |
| Market: | Greenville/Spartanburg |
| Submarket: | Outlying Pickens County |
| 2022 Traffic Count: | 13,600 VPD (SC Hwy. 8) |

PROPERTY OVERVIEW

Land for sale at the corner of Rice Road and Store Road in Easley, SC.

PROPERTY HIGHLIGHTS

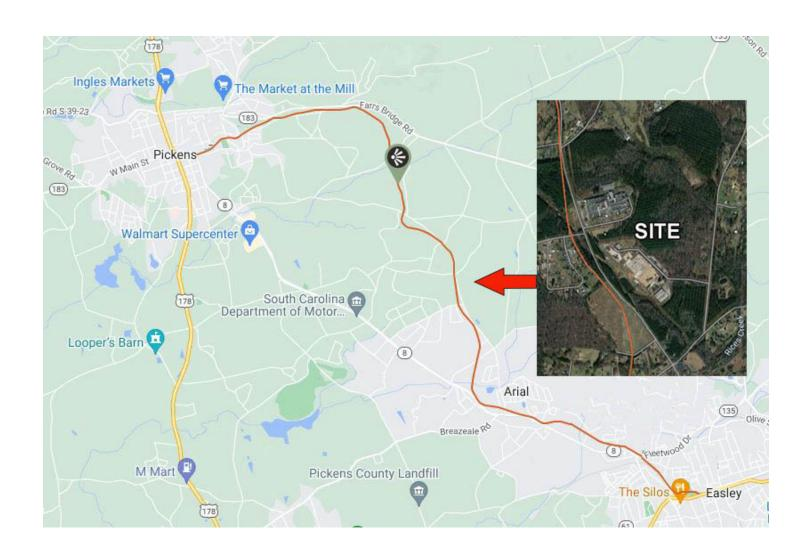
- · Located in an Opportunity Zone
- · Adajacent to the Doodle Trail
- · Utilities available
- · Owner will consider subdividing





REDEVELOPMENT OPPORTUNITY

Store Road and Rice Road Easley, SC 29640



MAP OF DOODLE TRAIL

Sammy DuBose 864 250 6836



SALE

REDEVELOPMENT OPPORTUNITY

Store Road and Rice Road Easley, SC 29640



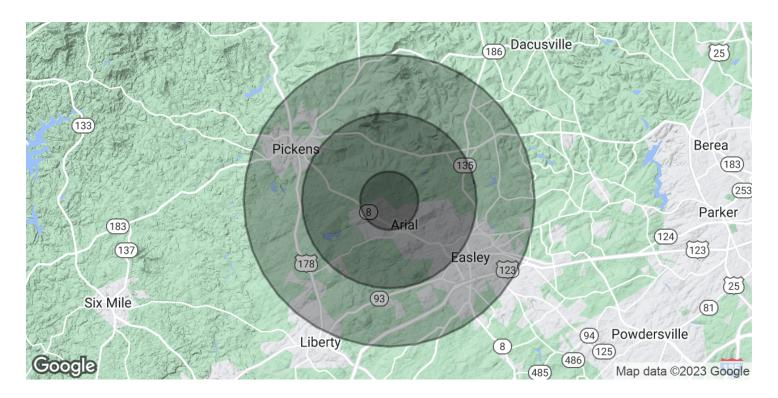
Sammy DuBose 864 250 6836



SALE

REDEVELOPMENT OPPORTUNITY

Store Road and Rice Road Easley, SC 29640



| POPULATION | 1 MILE | 3 MILES | 5 MILES |
|----------------------|-----------|-----------|-----------|
| Total Population | 1,176 | 11,243 | 33,130 |
| Average Age | 43.1 | 41.6 | 41.8 |
| Average Age (Male) | 40 | 37.6 | 39.2 |
| Average Age (Female) | 44.1 | 42.3 | 42.7 |
| | | | |
| HOUSEHOLDS & INCOME | 1 MILE | 3 MILES | 5 MILES |
| Total Households | 560 | 5,170 | 14,714 |
| # of Persons per HH | 2.1 | 2.2 | 2.3 |
| Average HH Income | \$51,912 | \$52,063 | \$63,719 |
| Average House Value | \$140,366 | \$140.325 | \$157,408 |

^{*} Demographic data derived from 2020 ACS - US Census

