

LEASE

50 S LIBERTY ST

Powell, OH 43065



LEASE RATE NEGOTIABLE

OFFERING SUMMARY

Available SF:	2,000 - 7,000 SF				
Lease Rate:	Negotiable				
Lot Size:	3.821 Acres				
Year Built:	2006				
Building Size:	Size: 42,319 SF				
Zoning:	Downtown Business District				
Market:	Delaware County				
Submarket:	Powell				

LOCATION OVERVIEW

The City of Powell is located 17 miles north of downtown Columbus and is nationally recognized as one of the best places to live. It has a quaint, small town atmosphere with all of the modern-day conveniences and amenities of a growing city. The property is located near the intersection of S Liberty Street and E Olentangy Street. It is situated on the main thoroughfare with other commercial establishments and is surrounded by residential developments.

PROPERTY HIGHLIGHTS

- 7,000± SF second floor office, with lobby, open work area, break room, conference room, gym, and private offices. Can be demised to 2,000± SF
- Plenty of parking
- Located in historic downtown Powell
- Close proximity to Village Green Park and City of Powell offices
- Great location for specialty shop or office space

PROPERTY WEBSITE

bit.ly/50sLibertySt

CBC-ASPIRE.COM

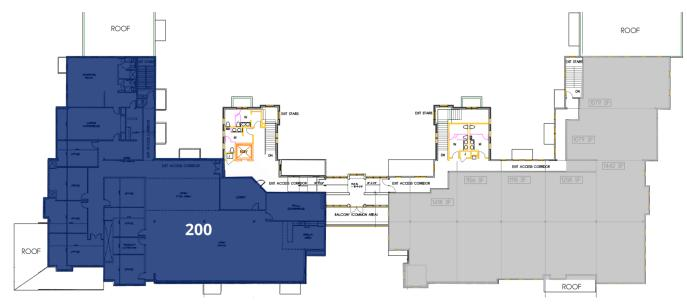
Chris Howard 614 341 9800 x104 choward@cbc-aspire.com Anthony Maronitis, CCIM, MS 614 341 9800 x103 amaronitis@cbc-aspire.com





50 S LIBERTY ST

Powell, OH 43065



LEGEND

Available

AVAILABLE SPACES

SUITE	TENANT	SIZE	TYPE	RATE	DESCRIPTION
200	Available	2,000 - 7,000 SF	NNN	Negotiable	Second floor office space with a lobby, open work area, and private

CBC-ASPIRE.COM










50 S LIBERTY ST - SUITE 200


Powell, OH 43065

















CBC-ASPIRE.COM

Chris Howard 614 341 9800 x104 choward@cbc-aspire.com Anthony Maronitis, CCIM, MS 614 341 9800 x103 amaronitis@cbc-aspire.com



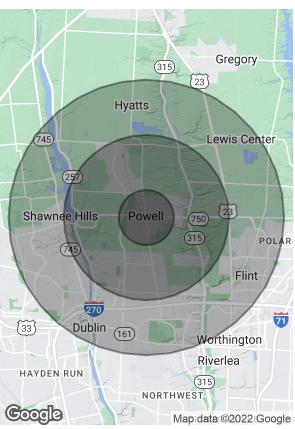


50 S LIBERTY ST

Powell, OH 43065



POPULATION	1 MILE	3 MILE	S 5 MILES
Total population	8,106	56,23	37 156,326
Median age	40.06	38.2	21 36.63
Total daytime population	6,189	42,46	155,298
Total businesses	475	1,92	28 6,560
HOUSEHOLDS & INCOME	1 MILE	3 MILE	S 5 MILES
Land Area (Estimated Square Miles)	3.53	31.2	28 73.95
Total households	2,883	20,42	26 59,632
Owner occupied	2,622	16,07	79 42,645
Renter occupied	261	4,34	16,986
Average HH income	\$199,018	\$159,83	\$143,034
TRAFFIC COUNTS	DIRECTION	YEAR	COUNT
#34: S Liberty St & Liberty Rd	N	2015	7,692 AADT
#35: Liberty St & Scioto St	N	2014	6,939 AADT
#50: E Olentangy St & Grace Dr S	Е	2014	11,247 AADT
#92: W Powell Rd & W Olentangy St	W	2004	14,580 AADT



CBC-ASPIRE.COM

Chris Howard 614 341 9800 x104 choward@cbc-aspire.com Anthony Maronitis, CCIM, MS 614 341 9800 x103 amaronitis@cbc-aspire.com

